Biomass Assessment

Combustion Gasification Propulsion Laboratory Indian Institute of Science

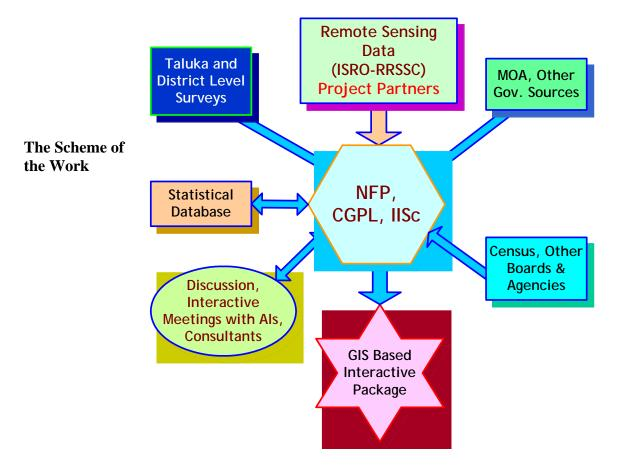
The Objective of the Assessment

To develop an electronic atlas of India to assess excess biomass availability to visualize local power potential

Sources of Data:

- ◆ Ministry of Agriculture (MoA, GOI) for crop data
- ◆ RRSSC (Regional Remote Sensing Centers of ISRO) for land use maps
- ◆ Consultants and Apex Institutions appointed by MNES, GOI
- ◆ Other institutions like Coir Board, Agricultural Universities, etc

IISc - National Focal Point for acquiring, assessing and processing the data from various sources into digital maps on a GIS format to be used by industrialists, planners and others.



Logistics and Considerations for Biomass Assessment

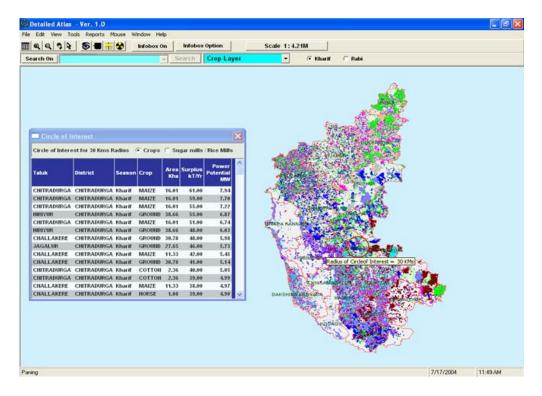
- MNES has conceptualised an approach to generate the bioresidue map of India in 1997.
- Consultants were commissioned to generate data on biomass production, utilization, and therefore excess biomass for power generation.
- About 400 taluks were surveyed in four phases.
- In each segment there were internal reviews and with experts. The
 objectives took appropriate course corrections there were
 improvements in the nature and quality of data acquisition and
 presentation.
- After analysing the Taluk survey reports it was found that district level data is more precisely available from various sources like MOA.
- District survey was further initiated by MNES to collect and consolidate the statistical data after a validation by Apex institutions.
- The integration of the crop data and Remote sense data provided by ISRO into a digital atlas developed by NFP.
- It is important to note that the assessment under consideration is to focus the potential of the biomass resources in any selected area based on the biomass essential uses .
- Also to provide a suggestive operational zone for biomass based power generation rather than being looked upon as a Land Information System or as a territorial reference map
- It is more intended for complementing the physical field survey. It is not a replacement for direct field survey.
- In the above context Biomass productivity data, particularly the agricultural crops are annual and will change depending on the choice of crops, rainfall, etc.
- For the data to be useful, the changing productivity should be accounted annually or biannually.
- The Survey reports provide the necessary crop parameters to be used for spatial classification of agricultural lands according to the crops grown spatially during Kharif & Rabi seasons.

- Keeping these aspects in mind, it is intended to embed only essential GIS and other tools into the package that are required for a proper illustration of the information sought, optimizing the computer resource demand allowing for faster response on use.
- The package will have two operating versions. First, with an unhindered data and information flow for the user to arrive at the first-cut data, to be used in a desktop PC and distributed on CDs.
- Second, the same data is to be made available on the Internet with layers of information, for a quick scan and for a preliminary investigation on these issues, but with limited illustrations and queries in order to optimize the web-time requirement as well as to allow to work on a optimally configured web-server. This approach has the advantage of providing a wider accessibility allowing direct user interaction.
- Following are the snap shots from the digital atlas visualizing the biomass assessment to project the power potential.

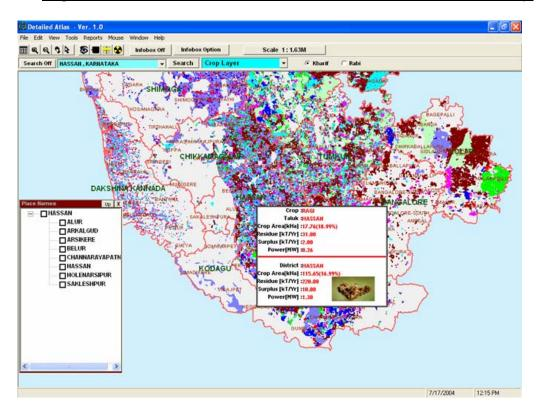
Digital Atlas Features

- Navigation from State to Taluk level either with search or latitude & longitude.
- Biomass and power assessment either on the circle of interest or region selected.
- Tool tip to show specific crop details with power spatially.
- Windows features of zooming, panning, help.
- Crow's fly Distance finding.
- Thematic view selection.

<u>Digital Biomass Atlas - A snap shot showing Circle of Interest</u>



Digital Biomass Atlas - Another screen shot with Tool tip



Concluding Remarks

- The user can now geo-graphically assess the Biomass specific to a place. The Analysis can be made based on the spatially distributed bio residues.
- By extracting the information from the statistical data and collaborating it with the Satellite data it is possible to assess the surplus available for power generation.
- The tools developed provide the feature to extend the analysis to any type of biomass generated on the land. Currently it has been covered for agricultural crop residues.